# DAVID WILSON PARTNERSHIP Connecting people and spaces

Appendix 2 Figures and Photographs Berkeley Estate, Topsham Rd, Topsham June 2024

## **Document Checking**

| Issue      | Prepared By | Date     |
|------------|-------------|----------|
| Planning A | PL          | 27/11/23 |
| Planning B | PL          | 20/3/24  |
| Planning C | PL          | 04/09/24 |

Prepared for:

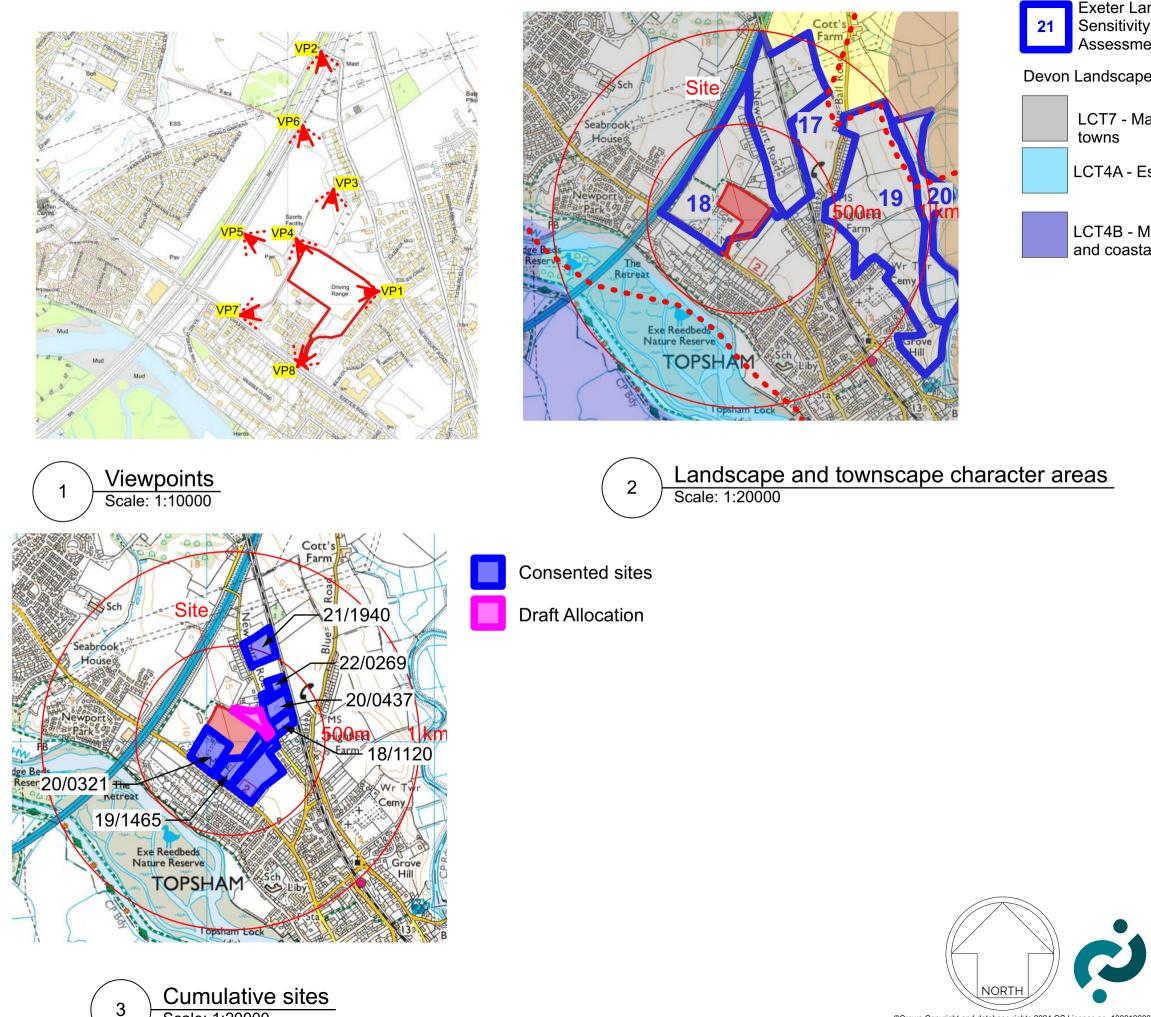
Prepared by: Peter Leaver CMLI David Wilson Partnership The Old School Ladywell, Pilton Barnstaple EX31 1QT

# 01271 374485

pete@davidwilsonpartnership.co.uk

Reference: 1576/H





Scale: 1:20000

©Crown Copyright and database rights 2024 OS Licence no. 100019980

| indscape<br>y<br>ent Zones         |     | Devon Character<br>Areas                                     |
|------------------------------------|-----|--|
| e Character Typ                    | es: |  |
| ain cities and                     |     | LCT3B - Lower rolling<br>farmed<br>and settled valley slopes |
| stuaries                           |     | LCT3E - Lowland plains                                       |
| <i>l</i> arine levels<br>al plains |     | LCT3C - Sparsely settled<br>farmed valley floors             |

| в   | 3-9-24   | Planning Issues    | DS  | PL |
|-----|----------|--------------------|-----|----|
| Α   | 19-04-24 | Preliminary Issues | DS  | PL |
| Rev | Date     | Comments           | Rev | Ch |

Ownership

- This drawing is copyright of David Wilson Partnership Limited. Permission is to be sought prior to using this document for anything other than what it was initially issued for.

### Survey Information

 It should be assumed that, no intrusive investigation work has been undertaken by David
Wilson Partnership Limited. For example loft spaces not entered, floor boards not lifted, wall coverings not removed, original structural elements not surveyed etc. It should also be assumed that the premises has not been checked for hazardous substances such as High Alumina Cement, Asbestos, Carbon Monoxide etc.

Planning - Drawings marked as 'Draft Issue' or 'Planning' are not to be used for construction purposes.

### Project Title

Housing Development

Project Address

Berkeley Park, Topsham

Drawing Title

Character, viewpoint locations, cumulative sites

Client Name/Organisation

Heritage Development (SW)

Drawing Number

Figure 1

Drawing Status

PLANNING

Scales 1:20000, 1:10000 Original Issue Date

01/06/24

**Original Paper Size** 

A3 Landscape


Drawn By ΤP

Checked ΡL

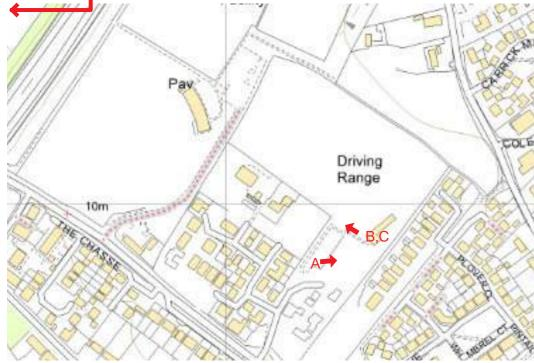
# **DAVID WILSON PARTNERSHIP** Connecting people and spaces


The Old School, Ladywell, Pilton, Barnstaple, Devon EX31 1QT T: 01271 374 485

W: davidwilsonpartnership.co.uk E: devon@davidwilsonpartnership.co.uk







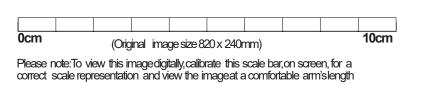


Please note: To view this image digitally, calibrate this scale bar, on screen, for a correct scale representation and view the image at a comfortable arm's length

| Page Size: A1 portrait | Project No. 1576<br>Date 10/05/24<br>Status: Planning | Client: Heritage Developments<br>Project: Berkeley Park, Topsham<br>Figure: Site | Connecting people and spaces |
|------------------------|---|--|------------------------------|
| Page Size: A1 portrait | Date 10/05/24<br>Status: Planning                     | Project: Berkeley Park, Topsham<br>Figure: Site                                  |                              |



Pav Driving Range VP1 Um

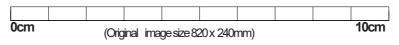


Distance 171m Grid Ref SX 9627 8901 Page Size: A1

Project No. 1576 Date 10/05/24 Status: Planning Client: Heritage Developments Project: Berkeley Park, Topsham Figure: VP1







| Please note: To view this image digitally, calibrate this scale bar, on screen, for a |  |
|---|--|
| orrect scale representation and view the imageat a comfortable arm's length           |  |

| Distance 630m         | Project No  |
|-----------------------|-------------|
| Grid Ref SX 9610 8966 | Date 10/0   |
| Page Size: A1 width   | Status: Pla |

No. 1576 /05/24 Planning

Client: Heritage Developments Project: Berkeley Park, Topsham Figure: VP2 Newcourt Rd /M5 Bridge









| Distance 630m         | Project No  |
|-----------------------|-------------|
| Grid Ref SX 9613 8928 | Date 10/05  |
| Page Size: A1 width   | Status: Pla |

Client: Heritage Developments Project: Berkeley Park, Topsham Figure: VP3 University Playing Fields lo. 1576 05/24 Planning








# Public footpath

Distance 147m Grid Ref SX 9602 8917 Page Size: A1

Project No. 1576 Date 10/05/24 Status: Planning Client: Heritage Developments Project: Berkeley Park, Topsham Figure: VP4 University Sports Ground PROW






| 0cm  | m (Original image size 820 x 240mm) |  |  |  |  |  |  |  |  |
|--|-------------------------------------|--|--|--|--|--|--|--|--|
| Please note: To view this image digitally calibrate this scale bar on screen for a |                                     |  |  |  |  |  |  |  |  |

| lease  | note:To  | view  | this ima | agedigital | y, calibrate | this | scale | bar,on s | screen, fo | or a |
|--------|----------|-------|----------|------------|--------------|------|-------|----------|------------|------|
| orrect | scale re | prese | ntation  | and viev   | v the imag   | geat | acom  | fortable | arm'slei   | ngth |

| Distance 263m         | Project No  |
|-----------------------|-------------|
| Grid Ref SX 9588 8919 | Date 10/05  |
| Page Size: A1 width   | Status: Pla |

Client: Heritage Developments Project: Berkeley Park, Topsham Figure: VP5 University Playing Fields, PROW o. 1576 )5/24 lanning






| 0cm | (Orig | inal ima | ge size 82 | 20 x 240r | mm) |  | 10cm |
|-----|-------|----------|------------|-----------|-----|--|------|







| Distance 240m         | Proje |
|-----------------------|-------|
| Grid Ref SX 9587 8897 | Date  |
| Page Size: A1 width   | Statu |

Please note: To view this image digitally, calibrate this scale bar, on screen, for a correct scale representation and view the imageat a comfortable arm's length

ject No. 1576 e 10/05/24 us: Planning

Client: Heritage Developments Project: Berkeley Park, Topsham Figure: VP7 Exeter Road









| 0cm | (Original image size 820 x 240mm) |  |  |  |  |  | 10cm |
|-----|-----------------------------------|--|--|--|--|--|------|

| Please note:To view this imagedigitally,calibrate this scale bar,on screen, for a |
|---|
| correct scale representation and view the imageat a comfortable arm's length      |

| Distance 170m         | Project No  |
|-----------------------|-------------|
| Grid Ref SX 9605 8888 | Date 10/0   |
| Page Size: A1 width   | Status: Pla |

No. 1576 /05/24 Planning

Client: Heritage Developments Project: Berkeley Park, Topsham Figure: VP8 Berkeley Park

